COMPARING THE CLIMATES OF MARS AND EARTH

A Look at Current Global Models

By Camille Cowan, Daniel Marsh, and Falko Judt

OVERVIEW

- Better models of Mars' atmosphere improves further exploration, answers fundamental questions about Earth's evolution, and may give clues as to how to Earth will continue to evolve
- The Mars Climate Database (MCD)
 - With this database, we measured 20 characteristics of Mars' atmosphere, including pressure, temperature, wind speeds, and composition.
- From these measurement, we discovered jet streams and a thermal gradient, similar to Earth's
- These data were compared to data produced by MPAS, used to model of the Earth

MODELING DATABASES

The Mars Climate Database (MCD)

- The MCD is a meteorological database created from the General Circulation Model (GCM) numerical models of Mars' atmosphere
- 109 output arguments, including temperature, density, pressure, wind speeds, and composition

The Model for Prediction Across Scales (MPAS)

 MPAS is a framework which uses unstructured Voronoi meshes and C-grid discretization to develop earth-systems simulations for atmosphere, ocean, and land and sea ice

ATMOSPHERIC CHARACTERISTICS OF MARS VS EARTH

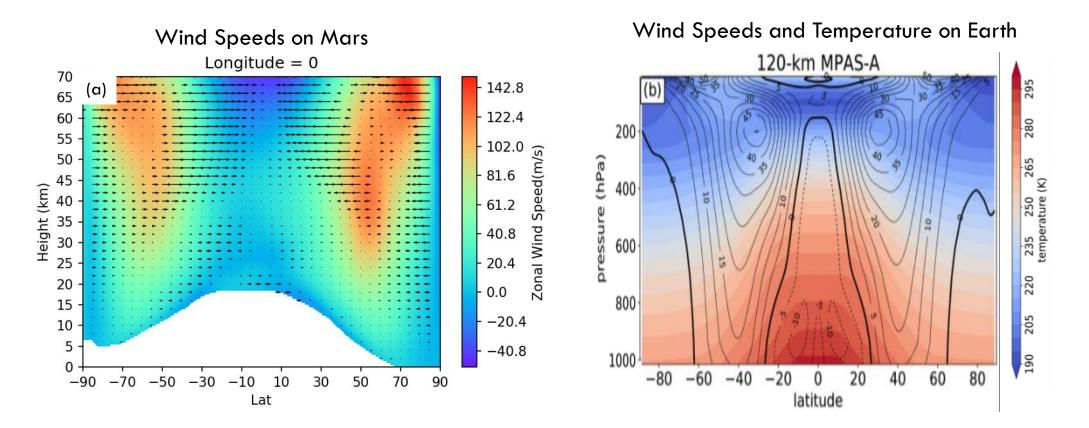
Average Yearly Value	Mars	Earth
Temperature	176 К	287 К
Pressure	6.16 hPa	985 hPa

CO ₂	94.9%	00.04%
N ₂	2.6%	78.1%
Ar	1.9%	00.9%
Others	.6%	20.96%

EXTREME OUTPUTS OF MARS VS EARTH

	Mars	Earth		
Highest Temperature	222 К	331 К		
Lowest Temperature	142 К	184 K		
Highest Surface Pressure	13.06 hPa	1085 hPa		
Lowest Surface Pressure	1.44 hPa	870 hPa		

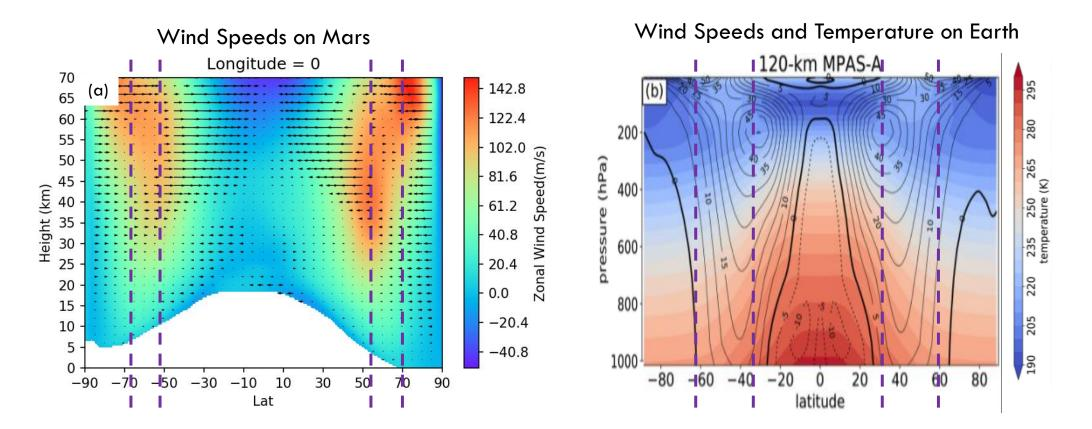
VERTICAL STRUCTURE OF WIND AND JET STREAMS



Note: Figure (b) was by R. Rios-Berrios, B. Medeiros, G. H. Bryan in their paper "Mean Climate and Tropical Rainfall Variability in Aquaplanet Simulations Using the Model for Prediction Across Scales-Atmosphere"

Rios-Berrios, R., Medeiros, B., & Bryan, G. H. (2020). Mean Climate and Tropical Rainfall Variability in Aquaplanet Simulations Using the Model for Prediction Across Scales-Atmosphere. Journal of Advances in Modeling Earth Systems, 12(10). https://doi.org/10.1029/2020ms002102

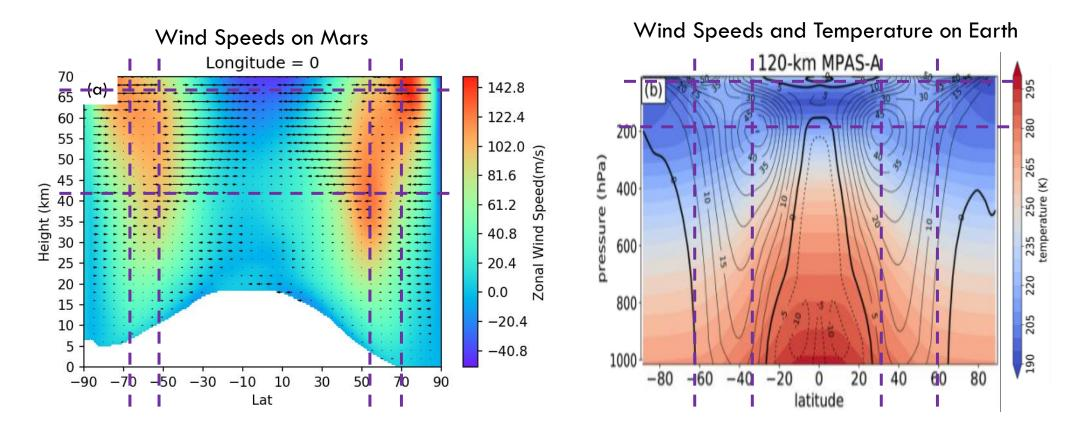
VERTICAL STRUCTURE OF WIND AND JET STREAMS



Note: Figure (b) was by R. Rios-Berrios, B. Medeiros, G. H. Bryan in their paper "Mean Climate and Tropical Rainfall Variability in Aquaplanet Simulations Using the Model for Prediction Across Scales-Atmosphere"

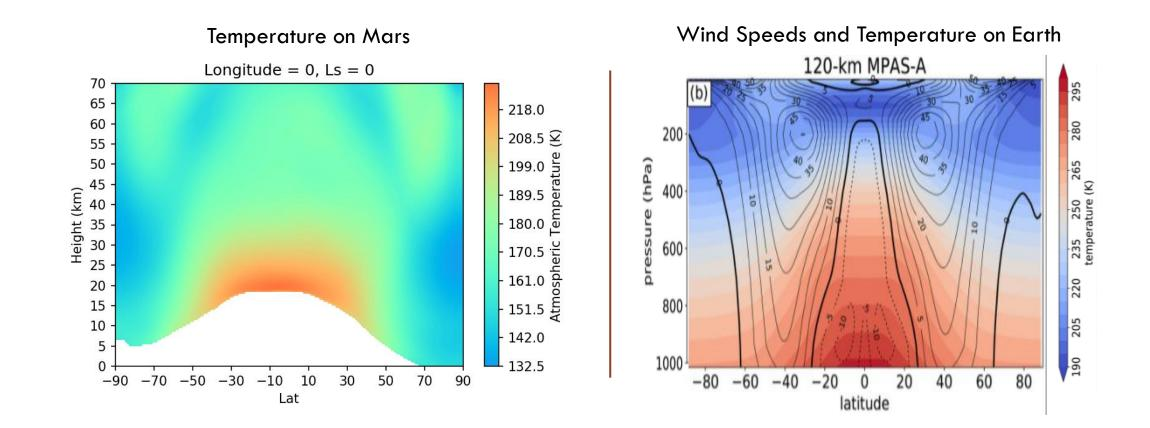
Rios-Berrios, R., Medeiros, B., & Bryan, G. H. (2020). Mean Climate and Tropical Rainfall Variability in Aquaplanet Simulations Using the Model for Prediction Across Scales-Atmosphere. Journal of Advances in Modeling Earth Systems, 12(10). https://doi.org/10.1029/2020ms002102

VERTICAL STRUCTURE OF WIND AND JET STREAMS



Note: Figure (b) was by R. Rios-Berrios, B. Medeiros, G. H. Bryan in their paper "Mean Climate and Tropical Rainfall Variability in Aquaplanet Simulations Using the Model for Prediction Across Scales-Atmosphere"

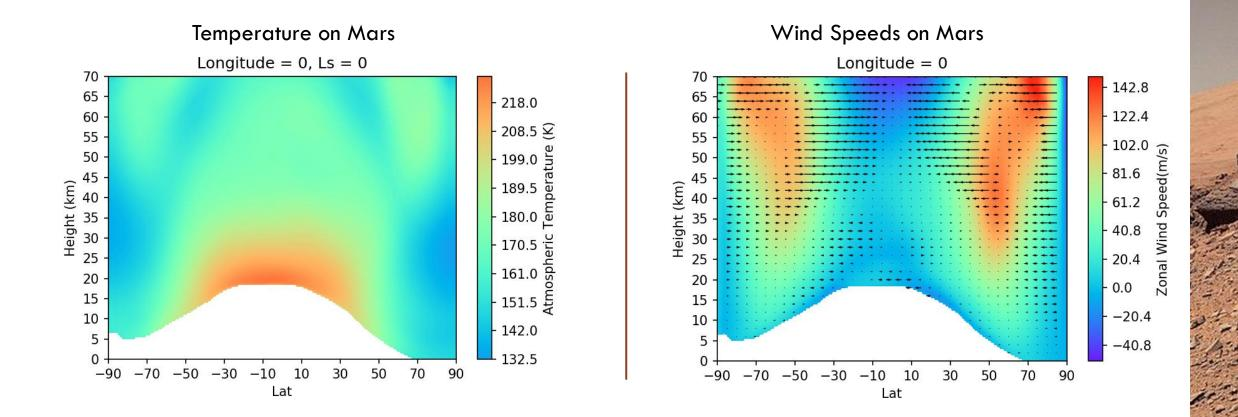
Rios-Berrios, R., Medeiros, B., & Bryan, G. H. (2020). Mean Climate and Tropical Rainfall Variability in Aquaplanet Simulations Using the Model for Prediction Across Scales-Atmosphere. Journal of Advances in Modeling Earth Systems, 12(10). https://doi.org/10.1029/2020ms002102



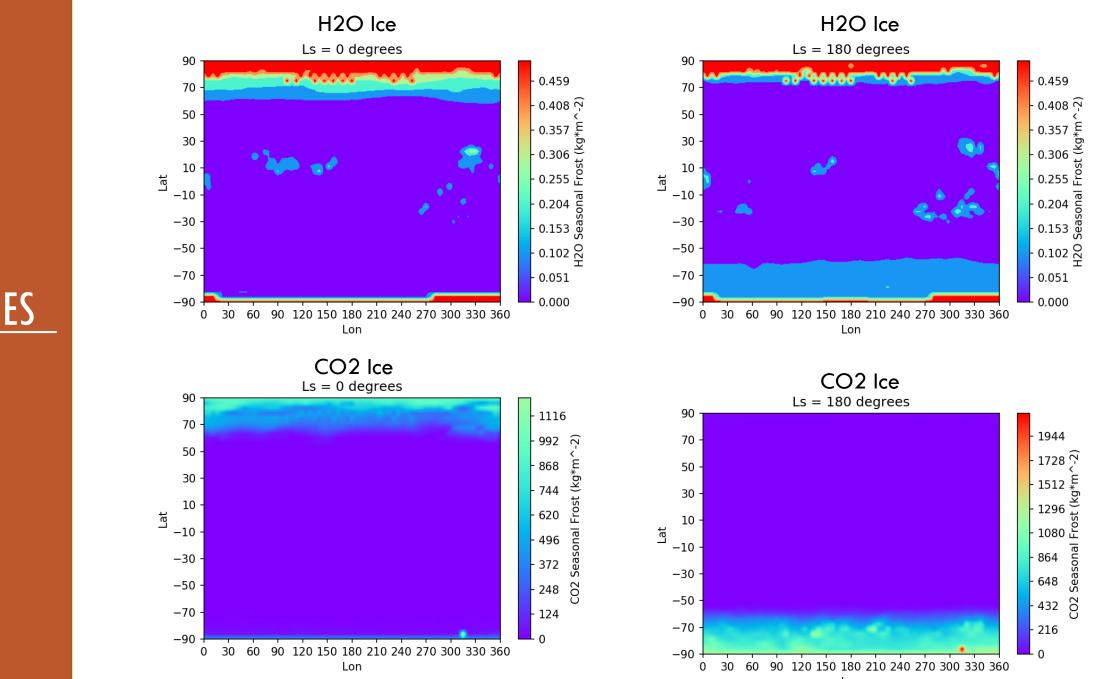
VERTICAL STRUCTURE OF TEMPERATURE

Note: Figure (b) was by R. Rios-Berrios, B. Medeiros, G. H. Bryan in their paper "Mean Climate and Tropical Rainfall Variability in Aquaplanet Simulations Using the Model for Prediction Across Scales-Atmosphere"

Rios-Berrios, R., Medeiros, B., & Bryan, G. H. (2020). Mean Climate and Tropical Rainfall Variability in Aquaplanet Simulations Using the Model for Prediction Across Scales-Atmosphere. Journal of Advances in Modeling Earth Systems, 12(10). https://doi.org/10.1029/2020ms002102



COMPARING TEMPERATURE GRADIENT WITH JET STREAM LOCATION



ICES

Lon

SUMMARY, NEXT STEPS, FURTHER INVESTIGATION

•Modeling a planet's atmospheric characteristics improve our understanding of physical processes, the planet's history, and physical mechanics

- •With the MCD, we were able to produce hundreds of datasets modeling Mars' atmosphere
- •There are many similarities, such as the thermal gradient and presence of jet streams; however, there are also many differences to be further investigated, such as the location and altitude of the jet streams
- •Further Investigation:
 - Modifying MPAS-A to work for a Mars aquaplanet
 - Why are the jet streams located where they are?
- Why do we see higher temperature at Jetstream locations on Mars, but not on Earth?